



Adelphi Road-UMGC-UMD

Purple Line Station Area

Sector Plan and Sectional Map

Amendment

Joint Public Hearing

Tuesday, January 18, 2022, 5:00 P.M.


Shubha Punase, AICP, LEED-GA

Project Manager Community Planning Division

Agenda Item #: PB Date: 1/18/2022

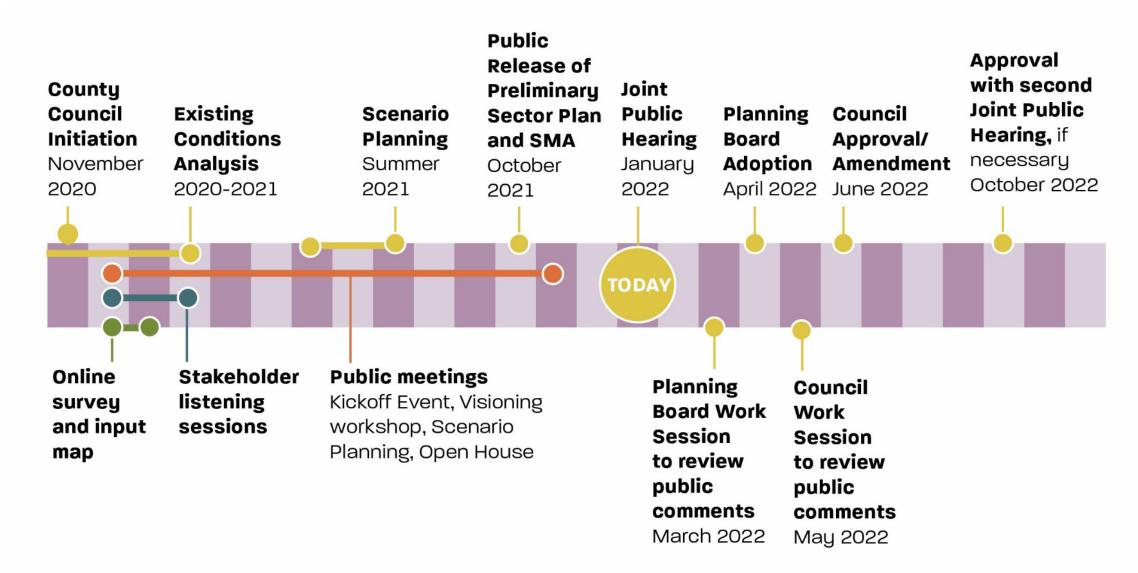


- Plan Overview
- Summary of Public/Stakeholder Engagement
- Highlights from Preliminary Sector Plan and Proposed Sectional Map Amendment (SMA)
- Schedule with Upcoming Legislative Dates





PROJECT SCHEDULE TIMELINE





COMMUNITY ENGAGEMENT SUMMARY



Community Inputs

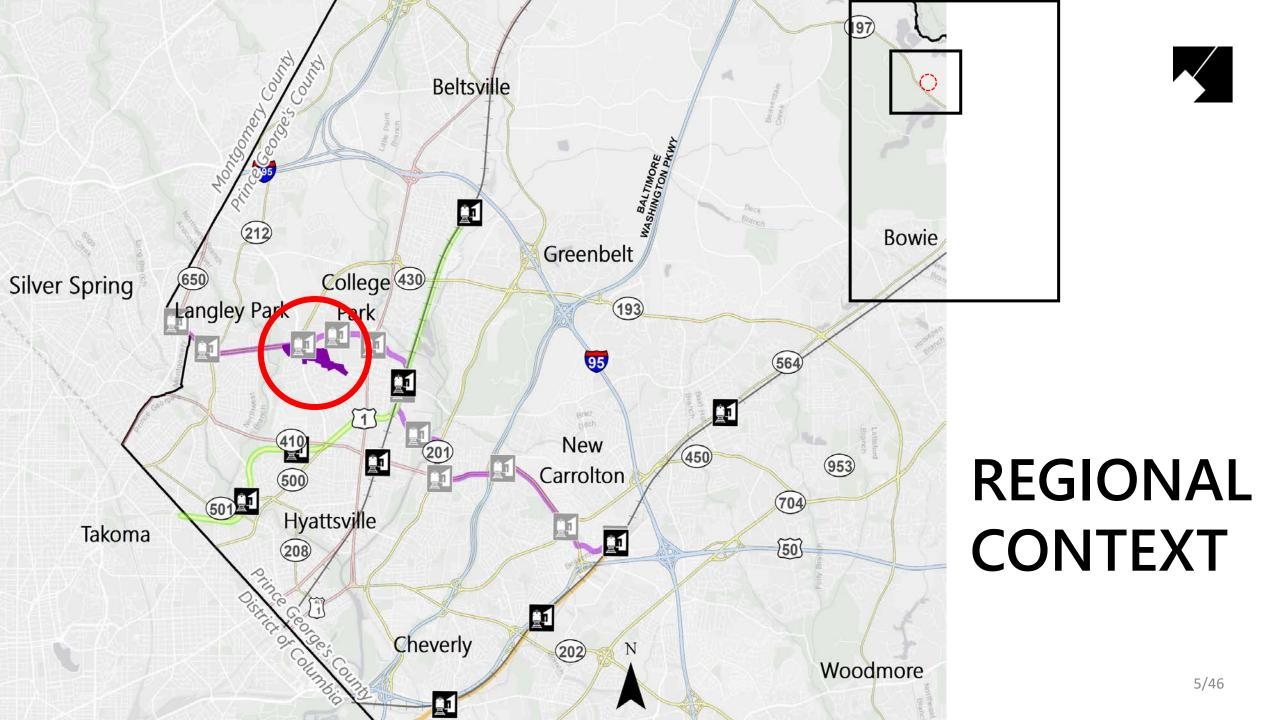
- Online Community Survey
- Online Interactive Map
- Virtual Stakeholder Listening Sessions and Meetings/ Virtual Office Hours
- Virtual Briefing to Municipal Board

Virtual Community Workshops and Meetings

- Scenario Planning Workshop
- Visioning Workshop
- Project Kickoff Meeting
- In-person and Virtual Public Open House and Information Sessions

Public Comments

- Vision & Goals Working Draft
- Scenario Presentation
- Emails/Letters







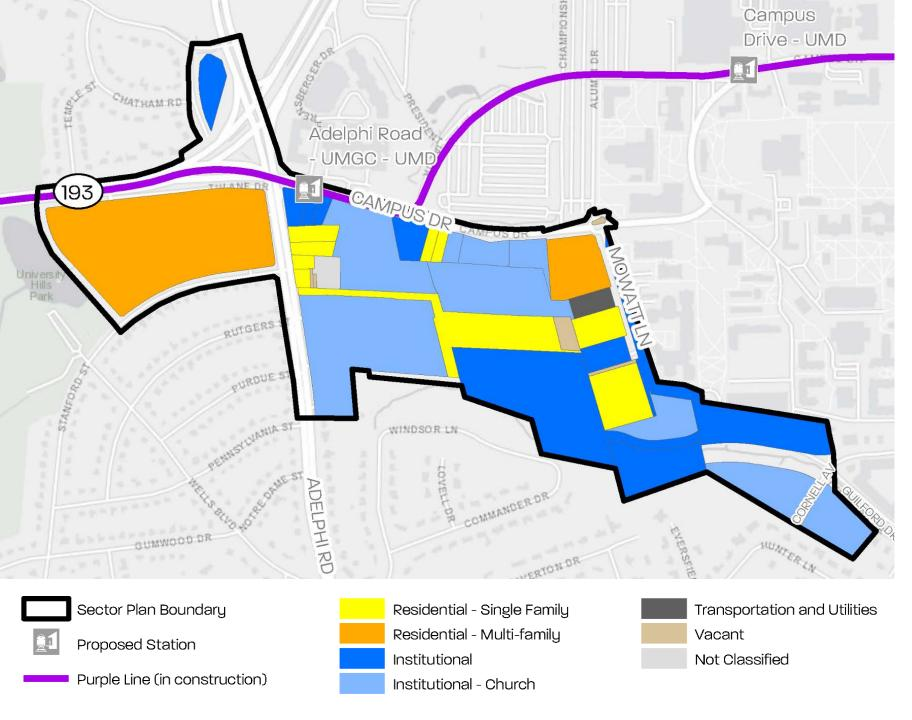
SECTOR PLAN BOUNDARY

Sector Plan Boundary

<u>L</u>a

Proposed Station

Purple Line (in construction)





EXISTING LAND USE

DEMOGRAPHICS*



24,212 residents in the sector plan area, which is 3% of the entire County population



DIVERSE

16% are Black and the number of residents who identify as Asian, two races, or other is rapidly growing. The Hispanic population grew by 43% in the past decade.



HIGHLY EDUCATED

58.6% aged 25+ have a bachelor's degree or higher, compared to 33% of Prince Georgians



YOUNG

More than 60% of residents are under 25 years old because of the large number of college students and young families.

THE STUDENT FACTOR



Many live in group quarters—such as oncampus dormitories

High percentage of renters and roommate situations

Median age of 22.0 years is 40% lower than the County



HEALTH AND EDUCATION WORKERS

42% of all jobs in the area are in the health and education fields.



PEDESTRIAN

22% of people walk to work/school, which is significantly more than the County overall (2%).



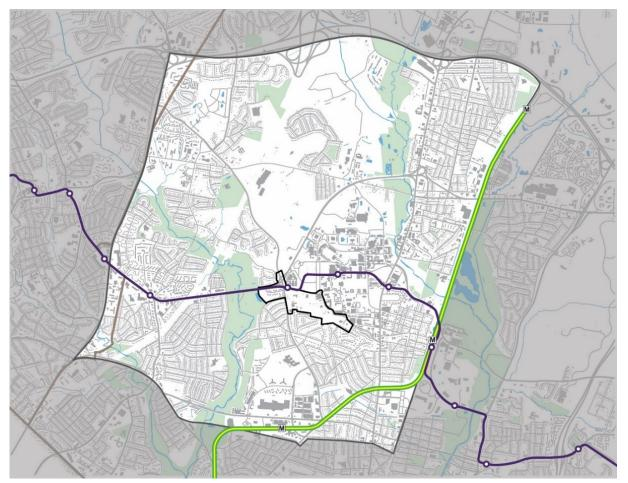
HIGH INCOMES

The median household income is \$81,359. 26% of residents make more than \$150,000.

Source: 2021 Adelphi Road Sector Plan - Market Study

*Data based on primary market area comprised of 9 MWCOG TAZs intersecting sector plan boundary within ½ mile of proposed Purple Line station

HOUSING DEMAND



RMA: This sector plan's primary residential market area (RMA) incorporates portions of the City of College Park and many neighborhoods outside the City of College Park, including Adelphi, Calvert Hills, Riverdale Park, and University Park.



Rental market serves UMD students seeking off-campus options as well as university staff and younger couples.

Age-restricted developments could attract active seniors interested in downsizing from their homes.

There is a limited supply of high-end, multifamily residential offerings throughout the area for faculty and staff.

Source: 2021 Adelphi Road Sector Plan - Market Study

SECTOR PLAN THEMES

The Adelphi Road-UMGC-UMD Purple Line Station Area Sector Plan aligns with Plan 2035's three guiding themes—Work, Live, and Sustain—underscoring the importance of weighing economic, social, and environmental decisions when creating land use policy.







LIVE




SUSTAIN



PLAN VISION



In 2047, the Adelphi Road-UMGC-UMD Purple Line Station is the center of a unique, vibrant, welcoming, inclusive, and accessible neighborhood that serves as a gateway to the University of Maryland. Residents live in a range of housing options in walking distance to jobs, classes, recreational opportunities, and exceptional public transit that connects to jobs throughout the broader region. This sustainable community focuses on providing safe access to local amenities and regional destinations through and a network of open spaces to relax, gather, and recreate.





Economic Prosperity

SECTOR PLAN ELEMENTS

Housing & Neighborhoods Transportation & Mobility Healthy Communities Land Use

Natural

Environment

Community Heritage,

Culture, & Design

Public Facilities





GOAL



In 2047, the Adelphi Road-UMGC-UMD Purple Line Station Area Sector Plan area is an attractive, vibrant, walkable, sustainable transit-oriented neighborhood that enhances the University of Maryland and the surrounding community.











LU 1

Create a high-intensity, mixed-use, pedestrian-oriented, and university- and transit-supportive neighborhood at the Adelphi Road-UMGC-UMD Purple Line Station Area (UMD West Campus Center). Discourage non-transit-supportive or automobile-oriented uses.

LU 2

Preserve key publicly owned natural areas to preserve environmental assets and create buffers between the UMD West Campus Center and adjacent neighborhoods.





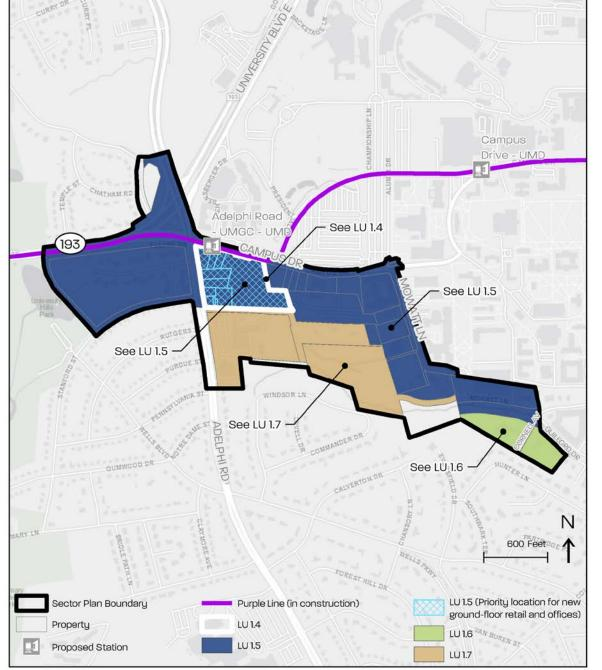


LU₃

Encourage and support the consolidation of parcels to facilitate the envisioned development.

LU 4

Assist property owners with the redevelopment of their properties.



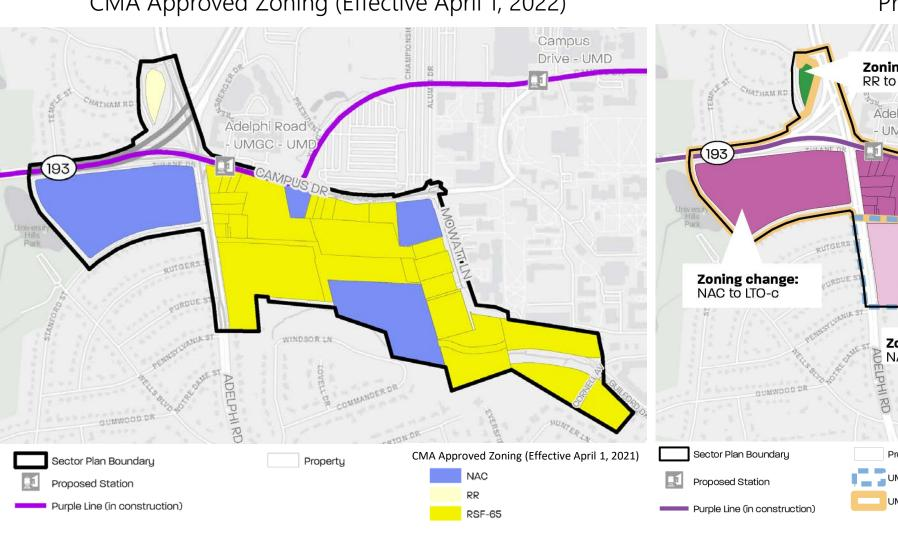




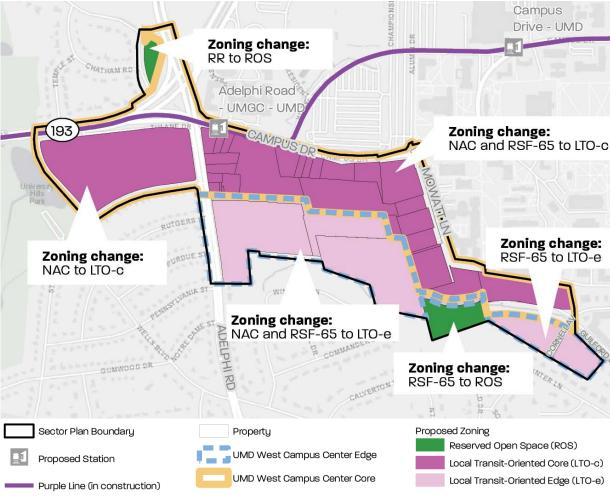
PROPOSED ZONING CHANGES



CMA Approved Zoning (Effective April 1, 2022)



Proposed Zoning





ECONOMIC PROSPERITY

GOAL

In 2047, the Adelphi Road-UMGC-UMD Purple Line Station Area Sector Plan area thrives through its support of the University of Maryland, the County's largest employer, and the diverse businesses that serve the neighborhood, the University, and a growing research and development sector.









ECONOMIC PROSPERITY

EP 1

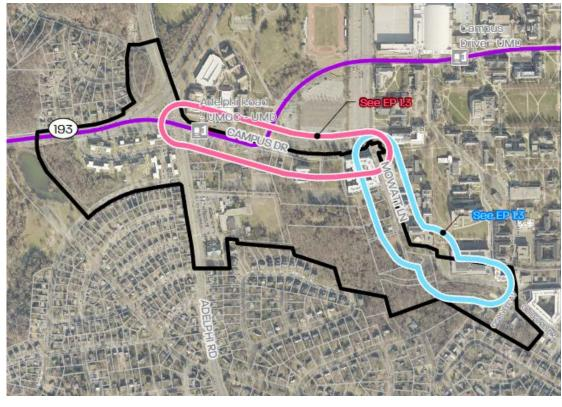
Create a neighborhood destination by attracting high-quality retail, eating, and drinking establishments, and services to the Adelphi Road-UMGC-UMD Purple Line Station.

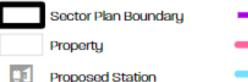
EP 2

Leverage the proximity of the County's largest employer, University of Maryland College Park (UMD), and the University of Maryland Global Campus (UMGC) for maximizing opportunities for business development.



Commercial Corridors

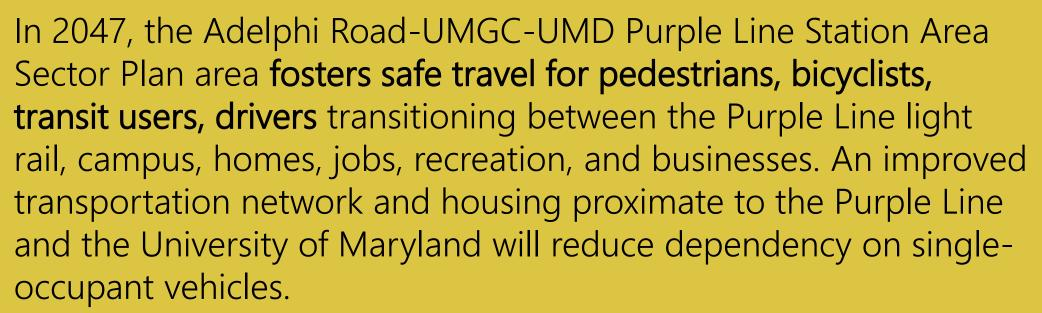




Purple Line (in construction) Campus Drive Commercial Main Street Mowatt Lane Commercial Main Street



GOAL















TM 1

Incorporate active transportation safety features, at tractive streetscaping,

and stormwater management best practices into all streets throughout the sector plan area.

TM 2

Minimize the potential motor vehicle traffic impact generated by all future developments in the sector plan area.

TM 3

Minimize and mitigate the environmental impacts of transportation infrastructure, facility design, and construction.





Rendering Credit: Stantec, M-NCPPC; Image Source: M-NCPPC





TM 4

Enhance active transportation infrastructure to support healthy and sustainable travel modes and attract businesses and employees.

TM 5

Increase connectivity through development of a comprehensive shareduse path and trail network.

TM 6

Create micro-mobility opportunities at key locations.

TM 7

As development occurs in the Sector Plan area, explore the potential of increasing connectivity to destinations throughout the County by expanding transit services and amenities.







Image Source: M-NCPPC

21/46



8 MT

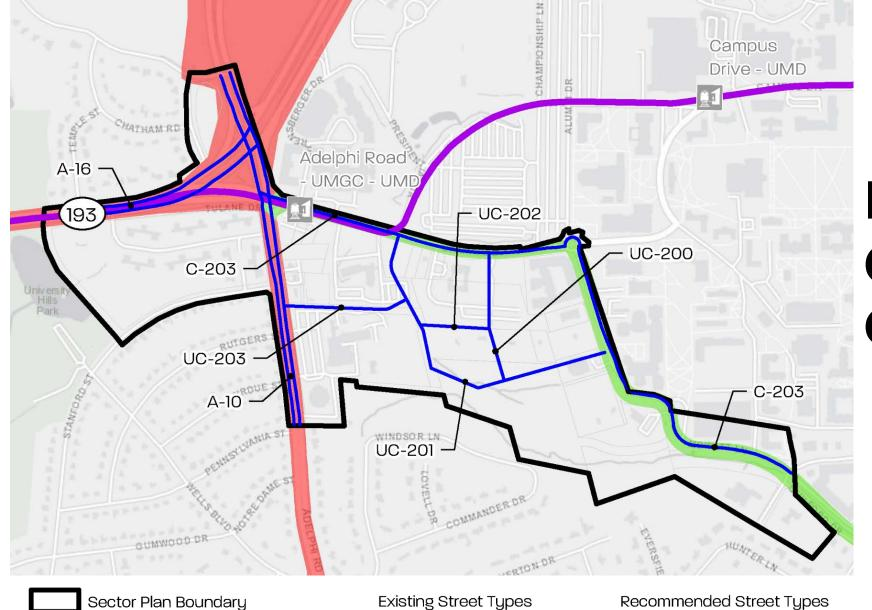
Support the County's efforts to achieve Vision Zero Prince George's, a Countywide Interdisciplinary approach to eliminate all trafficrelated fatalities and serious injuries.

TM 9

Manage parking to encourage walking, bicycling, transit, and other alternative modes of transportation.



Rendering Credits: Stantec; M-NCPPC

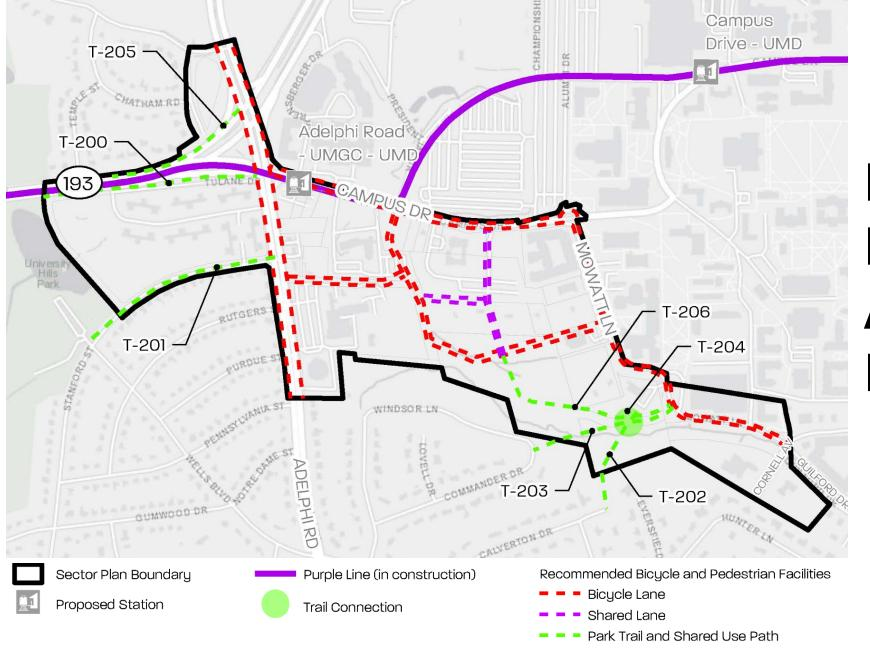




RECOMMENDED COMPLETE AND GREEN STREETS









RECOMMENDED PEDESTRIAN AND BICYCLE FACILITIES





GOAL

In 2047, the Adelphi Road-UMGC-UMD Purple Line Station Area Sector Plan area promotes sustainability by protecting valuable natural resources and incorporating and integrating existing natural features within the built environment.









NATURAL ENVIRONMENT

NE 1

Preserve the maximum amount of existing natural resources practicable within the context of creating urban, walkable communities. Ensure that areas of connectivity and ecological functions are maintained, restored, or established.

NE 2

Proactively address stormwater management.



Image Source: M-NCPPC





NATURAL ENVIRONMENT

NE 3

Reduce urban heat island effect, thermal heat impacts on receiving streams and public health, reduce stormwater runoff by increasing the percentage of shade and tree canopy over impervious surfaces, and use pervious surfaces.

NE 4

Preserve the tree canopy to support the conservation of the natural environment.

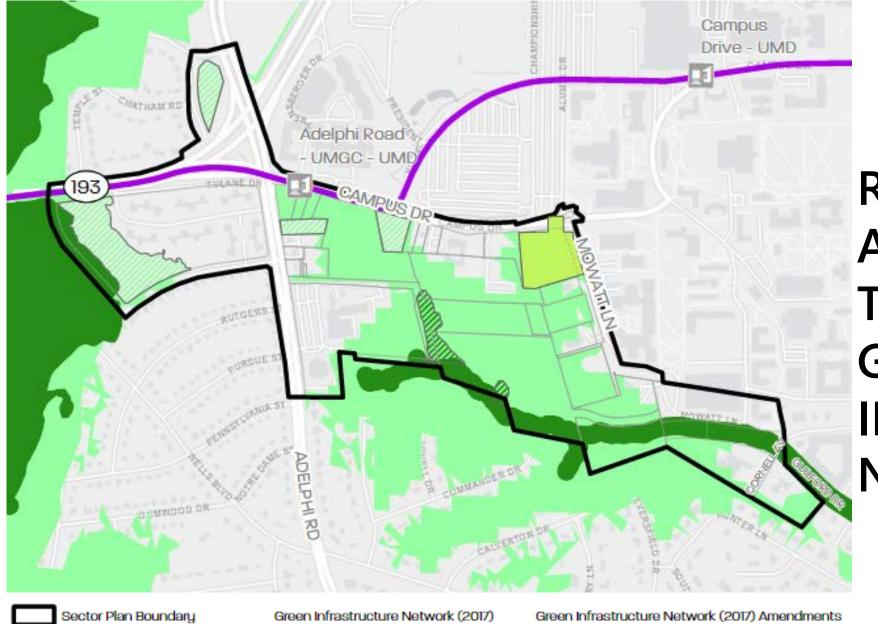
NE 5

Support local actions that mitigate the impact of climate change.





Image Source: M-NCPPC





RECOMMENDED **AMENDMENTS TO** THE **GREEN INFRASTRUCTURE NETWORK**

Property

Proposed Station

Purple Line (in construction)

Regulated Area **Evaluation Area** Addition (Evaluation Area)

Deletion (Evaluation Area) Addition (Regulated Area)



HOUSING AND NEIGHBORHOODS

GOAL



In 2047, the Adelphi Road-UMGC-UMD Purple Line Station Area Sector Plan area provides a range of housing options for a diverse population that meets the needs of the community and supports the anchor institutions and market demand to create an inclusive neighborhood.





HOUSING AND NEIGHBORHOODS

Mid-Rise Multifamily





Low-Rise Multifamily



Townhome





Image Source: M-NCPPC

HN₁

Construct a range of housing units affordable to students, employees, and seniors at transit-supportive densities proximate to the Adelphi Road-UMGC-UMD Purple Line Station.

HEALTHY COMMUNITIES

GOAL



In 2047, the Adelphi Road-UMGC-UMD Purple Line Station Area Sector Plan area encourages a healthy and active lifestyle for a variety of abilities with a range of opportunities to safely walk, bicycle, or ride transit to variety of fresh and healthy food sources, natural areas, and recreational opportunities.









HEALTHY COMMUNITIES



HC 1

Create opportunities for recreation and healthy food access within the Sector Plan area.

HC 2

Connect sector plan area residents to recreational and healthy food opportunities beyond the plan boundary.



COMMUNITY HERITAGE, CULTURE & DESIGN

GOAL



In 2047, the Adelphi Road-UMGC-UMD Purple Line Station Area Sector features an attractive built environment and public realm that celebrates the unique identity of the sector plan area as a gateway to the University of Maryland campus and the community at large, and presents diverse, inclusive, vibrant, and connected public spaces that integrate compatible uses, and maximize the benefits associated with the proximity to the transit station and adjacent campus.













COMMUNITY HERITAGE, CULTURE & DESIGN

HD₁

Transform the area closest to the Adelphi Road-UMGC-UMD Purple Line Station as a landmark gateway to the UMD campus, with a built form that presents distinctive design features that are inviting, safe, sustainable, comfortable, highly visible, accessible, and inclusive.

HD₂

Minimize and mitigate the impacts associated with new development on existing neighborhoods.











Image Source: M-NCPPC



COMMUNITY HERITAGE, CULTURE & DESIGN

HD₃

Create an integrated and connected street-and block layout that prioritizes pedestrians, promotes walkability, and provides safe and continued pedestrian connections within the sector plan area and to adjacent destinations.



Highlight and celebrate the history and culture of the University of Maryland and the broader community.

HD 5

Promote crime prevention Techniques and sustainable, green neighborhoods.






Rendering Credits: Stantec; M-NCPPC





Source: M-NCPPC



Source: MTA

35/46

PUBLIC FACILITIES

GOAL



In 2047, the Adelphi Road-UMGC-UMD Purple Line Station Area Sector Plan area features attractive urban parks, shared-use paths and public open spaces where residents choose to relax, gather, and play.











PF 1

Minimize and mitigate the impact on school capacity from any new developments

PF 2

Provide a variety of parks and recreational facilities in the Sector Area to create a vibrant transit-oriented development with public gathering spaces and areas, preserve environmental assets, and help address identified park needs.

PF 3

Ensure all residents are connected to parks, recreation, and open space.











Image Source: Montgomery Parks

RECOMMENDED PARKS, OPEN SPACES AND

TRAILS



Conservation Area (Fixed)

Proposed Park (Floating)

Recommended Bicycle and Pedestrian Facilities

■ ■ Bicycle lane

Shared Lane

Park Trail and Shared Use Paths

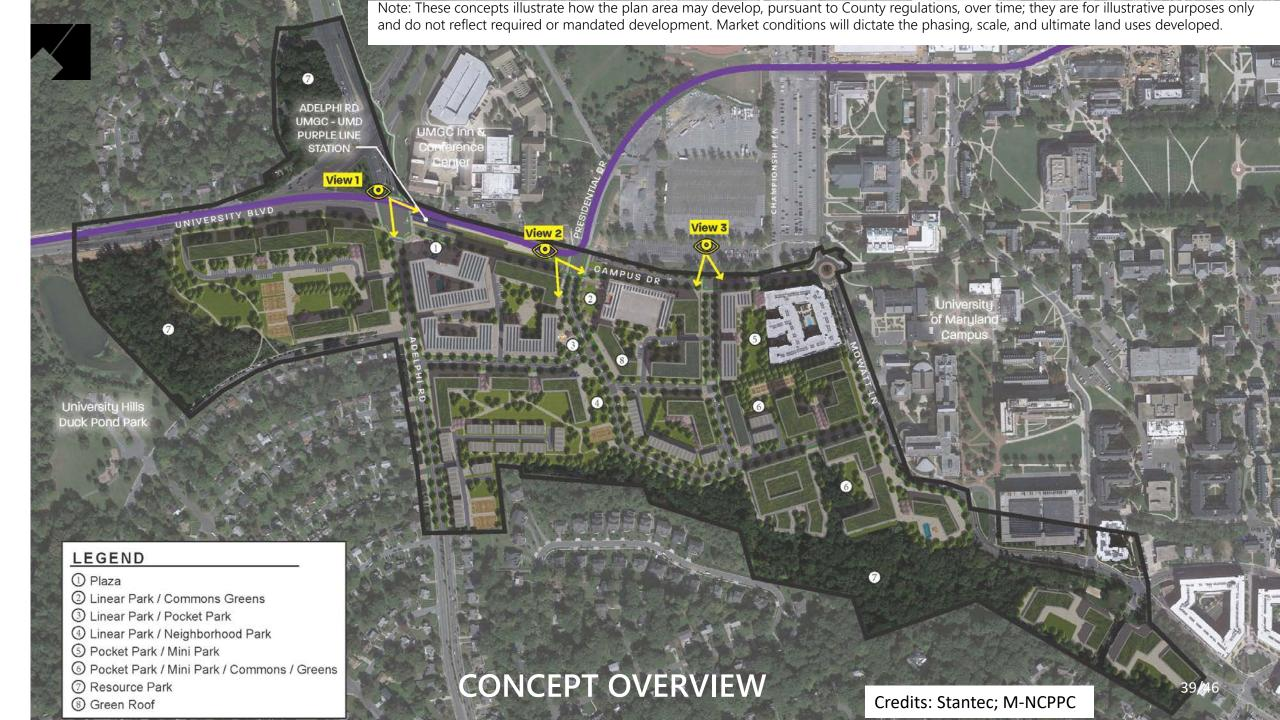
Sector Plan Boundary

Proposed Station

Purple Line (in construction)

Property









Note: These concepts illustrate how the plan area may develop, pursuant to County regulations, over time they are for illustrative purposes only and do not reflect required or mandated development. Market conditions will dictate the phasing, scale, and ultimate land uses developed.





they are for illustrative purposes only and do not reflect required or mandated development. Market conditions will dictate the phasing, scale, and ultimate land uses developed.





Note: These concepts illustrate how the plan area may develop, pursuant to County regulations, over time; they are for illustrative purposes only and do not reflect required or mandated development. Market conditions will dictate the phasing, scale, and ultimate land uses developed.

SUBMIT TESTIMONY

All public comments are due by close of business on Wednesday, February 2, 2022, when the record of public hearing testimony will close.

Written comments may be emailed to clerkofthecouncil@co.pg.md.us or faxed to (301) 952-5178.

Please note that written testimony or comments will be accepted in electronic format only.

NEXT STEPS

- Close of record for the Joint Public Hearing (JPH) testimony (February 2, 2022)
- Planning Board (PB) review of the digest of testimony and submission of the adopted Plan and SMA to the District Council (March 2022 April 2022)
- District Council review and adoption of the Plan and SMA (May 2022 June 2022)



http://bit.ly/AdelphiRd

Preliminary Sector Plan and

Proposed Sectional Map Amendment

FAQs

Market Study

Existing Conditions

Recordings of past community meetings

Virtual office hours

Survey results



Follow #ARSP on social

PROJECT TEAM CONTACTS



Shubha Punase, AICP, LEED Green Associate
Project Manager
Planner Coordinator, Long-Range Planning Section
Shubha.Punase@ppd.mncppc.org
301-780-8312



Michael Calomese
Deputy Project Manager
Senior Planner, Long-Range Planning Section
Michael.Calomese@ppd.mncppc.org
301-952-3179