WATER AND SEWER CATEGORY AMENDMENT

Sewershed Application Council District	Development Proposal/ Tax Map Location	Acreage/ Zoning	Current Category	Requested Category	Executive's Recommendation	Council Approval
Blue Plains						
22/BP-01 Muirkirk	Two distribution warehouses with combined 220,200 SF. 9 C/D-4; Parcels 84, 85, 91, 115,	22.72 I-3/ IE	S5	S4	S4	S4
District 1	116, 117, 118, 128 & Lot 30	115				
Western Branch						
22/W-01 Darcey Farm	102 single-family detached units; minimum 2,700 SF; minimum sales price \$550,000. 83 B-1/2/3, Parcels 32, 44 & 96	153.24 R-A/	5	4	4	4
District 6		AR				
22/W-02 Rustic Woods	38 single-family detached units; minimum 3,000 SF; minimum sales price \$600,000.	31.31 R-R/ RR	5	4	4	Withdrawn
District 4	29 E/F-3/4; Parcels A & 227; Lot 17 & Outlot A	TCT.				
22/W-03 4805 Church Road	8 single-family detached units; minimum 4,000 SF; minimum sales price \$700,000. 46 C/D-4; Parcel 55	9.93 R-E/ RE	5	4	4	4
District 6	40 C/D-4, Falcel 33					
<u>Piscataway</u>						
22/P-01 8115 & 8117 Holly Lane	2 single-family detached units; minimum 3,500 SF; minimum sales price \$650,000. 126 B-3; Lots 2 & 3	.968 & 1.05 R-E/ RE	5	3	3	3
District 9	120 2 0, 2010 2 00 0	112				
22/P-02 8935 Dyson Road Commercial Center	Retail space consisting of 73,000 SF of floor area; 135 C/D-4; p/o Parcel 114 & Parcel A	.47 +- C-M/ CS	5	4	4	4

District 9

WATER AND SEWER CATEGORY AMENDMENT

Sewershed Application Council District	Development Proposal/ Tax Map Location	Acreage/ Zoning	Current Category	Requested Category	Executive's Recommendation	Council Approval
Mattawoman						
22/M-02 17010 Indian Head Highway District 9	One (1) single-family detached unit; minimum 3,500 SF; to be developed and occupied by owner. 161 C-3; Parcel 58	2.69 R-R/ RR	5	3	3	3
22/M-03 Love and Light Senior Care, LLC	A senior residential assisted living facility; approximately 4,679+ SF building; 161 C-4; Parcel 198	1.08 R-A/ AR	5	Interim Septic System usage	*Approve with conditions	* Approve with conditions

District 9

Category 3 – Community System

Category 4 – Community System Adequate for Development Planning

Category 5 – Future Community System

Category 6 – Individual System

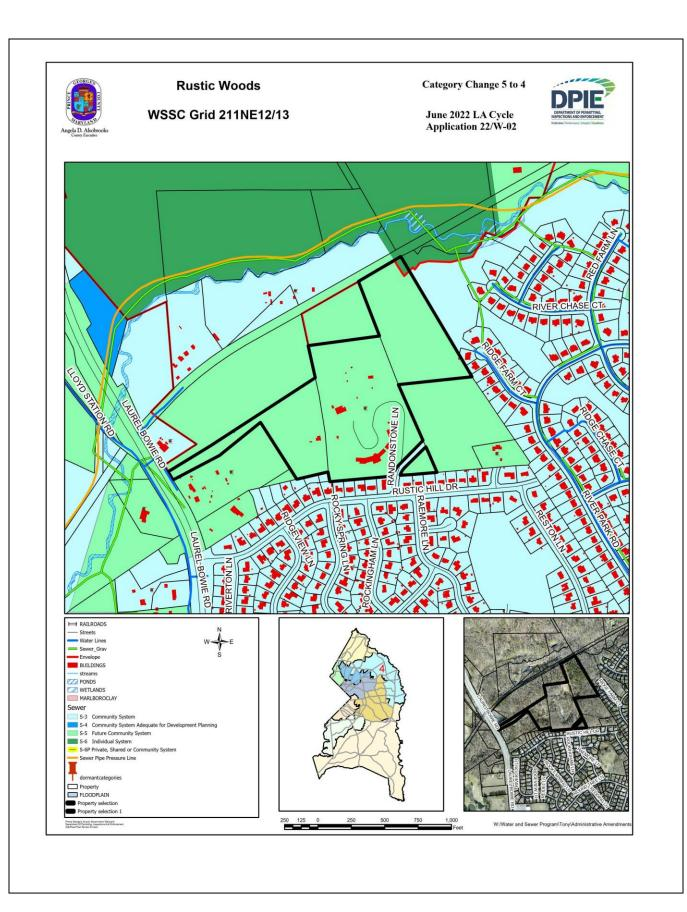
^{*}Contingent upon findings and in meeting all requirements set forth by the Prince George's County Health Department

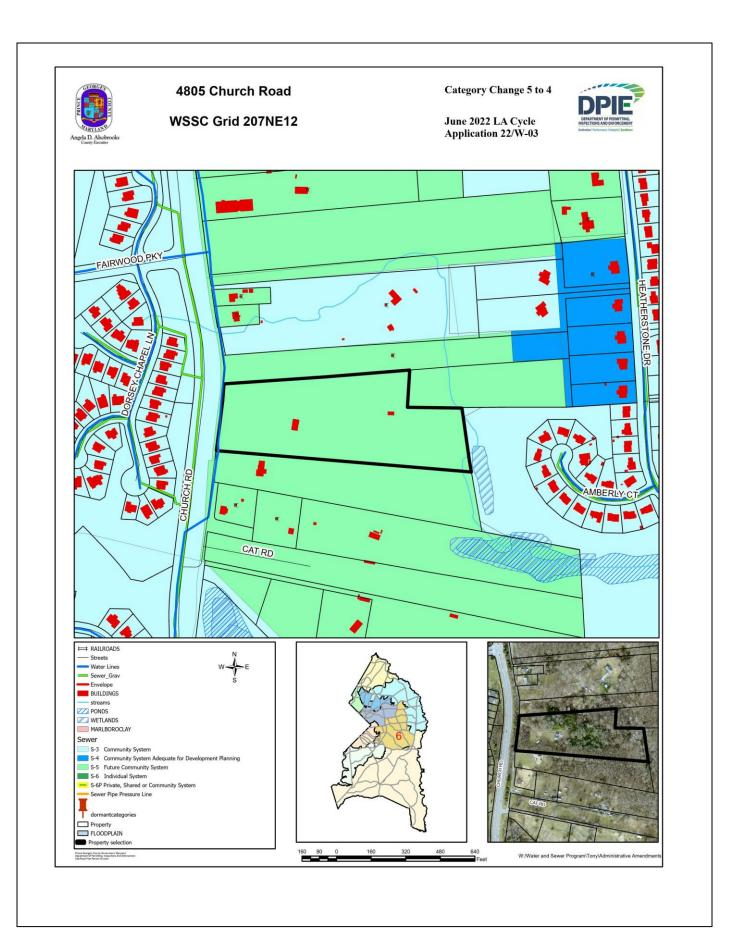
APPLICATIONS		REQUEST	MAP#
Blue Plains 22/BP-01	Muirkirk	S5 to S4	1
Western Branch			
22/W-01	Darcey Farm	5 to 4	2
22/W-02	Rustic Woods	5 to 4	3
22/W-03	4805 Church Road	5 to 4	4
<u>Piscataway</u>			
22/P-01	8115 & 8117 Holly Lane	5 to 3	5
22/P-02	8935 Dyson Road Commercial Center	5 to 4	6
<u>Mattawoman</u>			
22/M-02	17010 Indian Head Highway	5 to 3	7
22/M-03	Love and Light Senior Care LLC	Interim Septic	8
		System Usage	

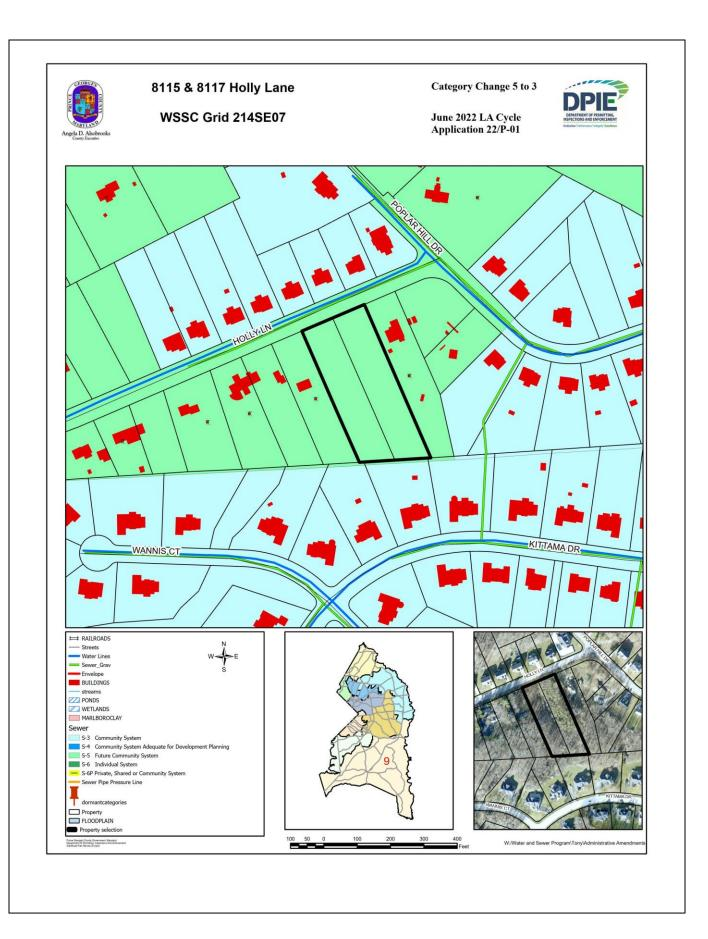
Muirkirk Category Change S5 to S4 June 2022 LA Cycle Application 22/BP-01 WSSC Grid 216/217NE06 VIRGINIA MANOR RD ONRP WB ICC HWY ICC HWY ICC HWY EB.ICC HWY OFRP VIRGINIA MANOR RD StreetsWater Lines - Envelope BUILDINGS streams PONDS WETLANDS MARLBOROCLAY S-3 Community System S-4 Community System Adequate for Development Planning S-5 Future Community System S-6 Individual System S-6P Private, Shared or Community System Sewer Pipe Pressure Line dormantcategories Property FLOODPLAIN Property

W:/Water and Sewer Program\Tony\Administrative A

Category Change 5 to 4 **Darcey Farm** WSSC Grid 203SE09/10 June 2022 LA Cycle Application 22/W-01 KENWOOD VILLAGE LI 1 Streets Water Lines BUILDINGS streams PONDS WETLANDS MARLBOROCLAY S-Sevier \$-3 Community System \$-4 Community System Adequate for Development Planning \$-5 Future Community System \$-6 Individual System \$-6P Private, Shared or Community System Sewer Pipe Pressure Line dormantcategories PECOTTGIS02.DB0.Property_Flattened_Py FLOODPLAIN PGCOTTGIS02.DB0.Property_Flattened_Py selection Darcey Prince Seorge's County Government, Maryland Department Of Fernisting, Impections And Enforcement, Site-Road Plan Review Division W:/Water and Sewer Program\Tony\Administrative Ar







Angel D. Alsobrook

8935 Dyson Road Commercial Center

WSSC Grid 216SE08

Category Change 5 to 4





