WATER AND SEWER CATEGORY AMENDMENT

Sewershed Application Council District	Development Proposal/ Tax Map Location	Acreage/ Zoning	Current Category	Requested Category	Executive's Recommendation	Council Approval
Parkway						
22/PW-01 13299 Baltimore Avenue	A gas station, and beverage store, not to exceed 5,000 SF of gross floor area 9 F-3; Parcel 52	3.64 CS	5	4	3	3
District 1	71-5, 1 arcci 32					
Blue Plains						
22/BP-02 Old Gunpowder Road Spur	One single family detached residence consisting of 4,500 SF of livable space; home to be occupied by the current landowner	0.598 RR	S5	S 3	S3	S3
District 1	8 F-4; Parcel 75					
22/BP-03 U.S. Bureau of Engraving and Printing	A new federal currency production facility consisting of four (4) buildings, encompassing 1,225,103 gross square footage 13 D/E-4; 19 D/E-1/2/3	104.21 ROS	6	3	3	3
District 1						
Western Branch						
22/W-04 Rachakonda Property	One single family detached residence consisting of 8,000 SF of livable space; home to be occupied by the current landowner	3.0 AR	5	3	4	3
District 4	36 E-2; Parcel 324					
22/W-05 C. Harrison Home	Existing single family detached residence consisting of 1,960 SF of livable space, requesting access to available public water and sewer	3.34 RE	5	3	3	3
District 6	services for future conversion of home 84 C-1; Parcel 8					

WATER AND SEWER CATEGORY AMENDMNT

Sewershed Application Council District	Development Proposal/ Tax Map Location	Acreage/ Zoning	Current Category	Requested Category	Executive's Recommendation	Council Approval
Western Branch						
22/W-06 Norwich Place Property District 6	One single family detached residence consisting of 4,700 SF of livable space; home to be occupied by the current lot owner; recorded lot located in Brock Hall Manor subdivision 84 C-2; Lot 2	0.8490 RE	5	3	3	3
22/W-07 Bella Crown Foundation LLC Property District 6	One single family detached residential unit with a minimum 2,000 SF of livable space, and a minimum sales price of \$500,000 83 C-3; Parcel 66	1.0 RE	5	3	3	3
22/W-08 301 Gas N Go District 6	Remodel of an existing gas station/convenience store, adding quick service food and beverage; gross floor area not to exceed 5,000 SF 93 C-2; Parcel 182	0.9860 RMF-48	5	Continue use of well and septic systems	Conditional upon all County Health Department findings and conditions being met	Conditional upon all County Health Department findings and conditions being met
22/W-09 Carozza Property District 9	199 TH units with a minimum 1,350 – 1,850 SF of floor area; minimum sales price \$400,000; 401 multifamily units in two buildings with minimum 650 – 1,125 SF of floor area; minimum sales price \$1,900 – \$2,800 monthly rental; and 5-6 retail buildings with minimum floor area of 40,000 – 50,000 SF 99 & 100 F-1/2 & A-2/3; Parcels 32, 35 and 92	59.932 CGO/ M-X-T	5	4	4	4
22/W-10 Tucker Property District 9	One single family detached residence consisting of 3,105 SF of livable space; home to be occupied by the current parcel owners	2.0 RR	5	3	3	3

118 F-4; Parcel 25

WATER AND SEWER CATEGORY AMENDMENT

Sewershed Application Council District	Development Proposal/ Tax Map Location	Zoning/ Acreage	Current Category	Requested Category	Executive's Recommendation	Council Approval
Mattawoman						
22/M-04 Buick GMC of Brandywine District 9	Existing auto dealership seeking to connect to public systems under construction and when available 154 F-2; Parcel 22	6.66 TAC-E	5	3	3	3
Countywide Redesignations/ Map Amendments/ Water/Sewer Connection Confirmations						
District 4	Maple Avenue, Old Laurel Bowie Road & 4 th Street		S5	S 3	S3	S 3
District 9	9105, 9107 & 9205 Old Marlboro Pike		5	3	3	3

Category 3 – Community System

Category 4 – Community System Adequate for Development Planning Category 5 – Future Community System

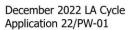
Category 6 – Individual System

APPLICATIONS		REQUEST	MAP#
<u>Parkway</u>			
22/PW-01	13299 Baltimore Avenue	3	1
Blue Plains			
22/BP-02	Old Gunpowder Road Spur	S 3	2
22/BP-03	U.S. Bureau of Engraving and Printing	3	3
Western Branch			
22/W-04	Rachakonda Property	4	4
22/W-05	C. Harrison Home	3	5
22/W-06	Norwich Place Property	3	6
22/W-07	Bella Crown Foundation LLC	3	7
	Property		
22/W-08	301 Gas N Go	Interim	8
		Systems	
		Usage	
22/W-09	Carozza Property	4	9
22/W-10	Tucker Property	3	10
<u>Mattawoman</u>			
22/M-04	Buick GMC of Brandywine	3	11
Countywide			
Redesignations			
District 4	Maple, Old Laurel Bowie & 4th	S3	12
District 9	9105, 9107 & 9205 Old Marlboro Pike	3	13

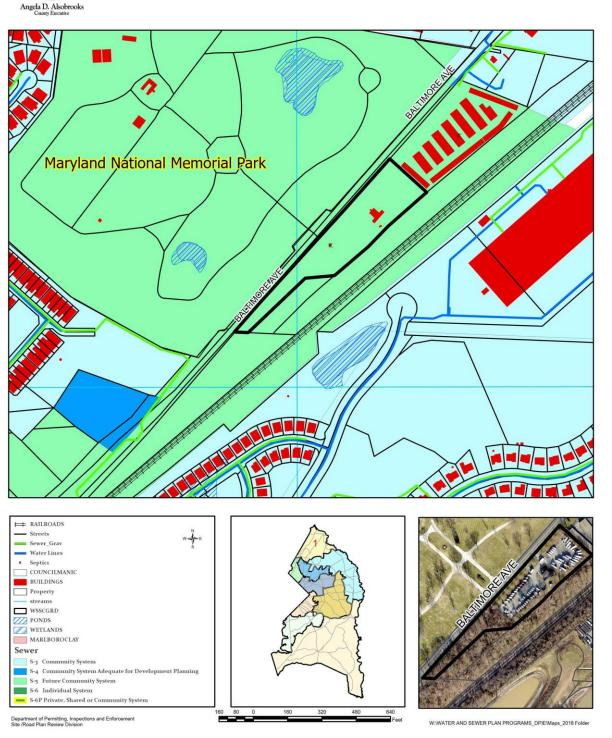
Angela D. Alsobrooks

13299 Baltimore Avenue WSSC Grid 217NE07

Category Change 5 to 4







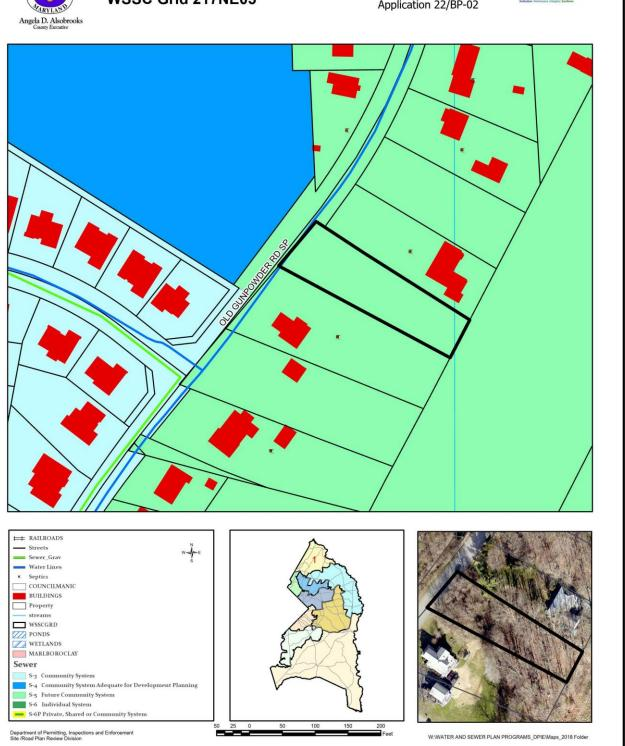


Old Gunpowder Road WSSC Grid 217NE05

Category Change S5 to S3



December 2022 LA Cycle Application 22/BP-02



Angela D. Alsobrooks

U.S. Bureau of **Engraving and Printing**

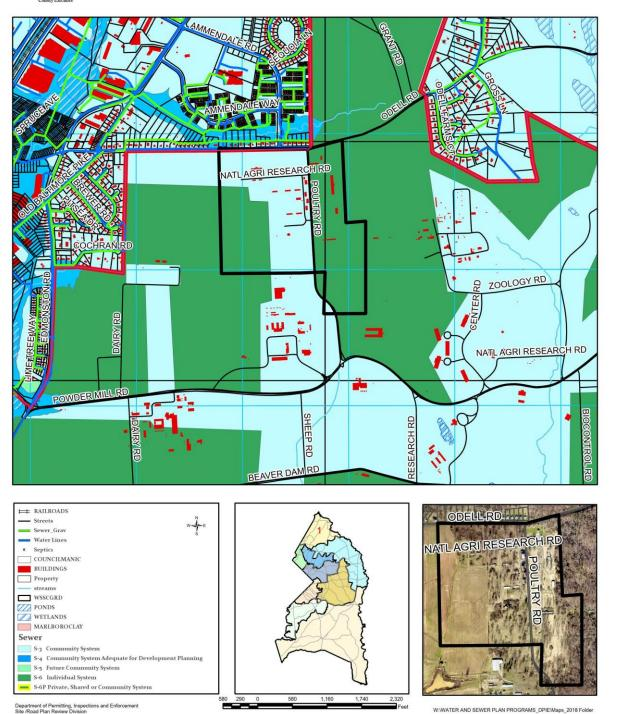
WSSC Grid 214NE06/07

Category Change 6 to 3



W:\WATER AND SEWER PLAN PROGRAMS_DPIE\Maps_2018 Folder

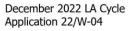
December 2022 LA Cycle Application 22/BP-03



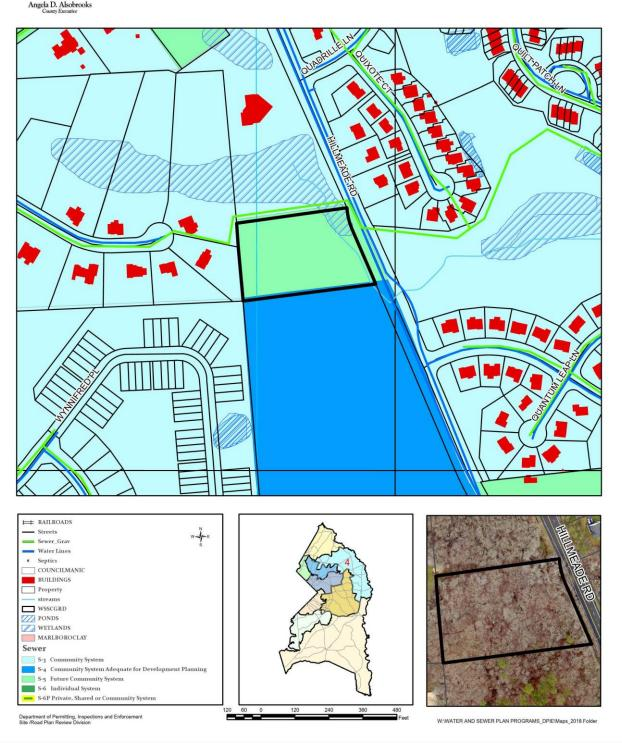


Rachakonda Property WSSC Grid 210NE10

Category Change 5 to 3



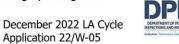






C Harrison Home WSSC Grid 203SE12

Category Change 5 to 3









S-6 Individual System
S-6P Private, Shared or Community Sys

Department of Permitting, Inspections and Enforcement Site /Road Plan Review Division

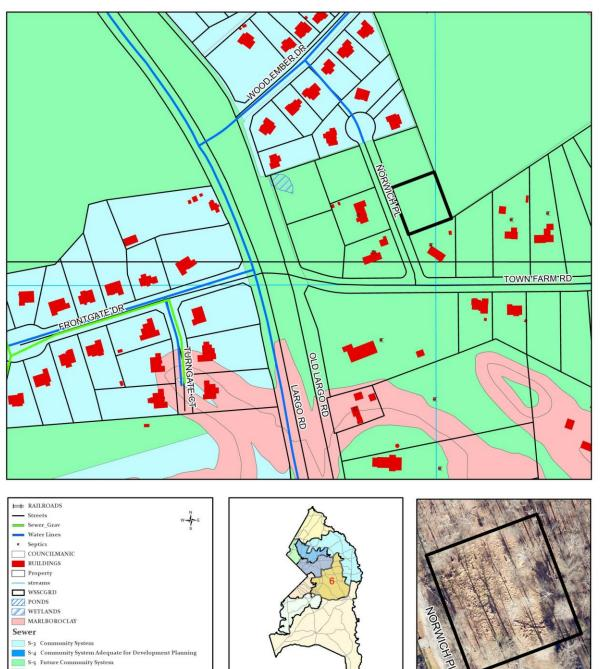
Norwich Place Property WSSC Grid 203SE12

Category Change 5 to 3



W:\WATER AND SEWER PLAN PROGRAMS_DPIE\Maps_2018 Folder

December 2022 LA Cycle Application 22/W-06



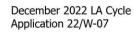
Angela D. Alsobrool

Department of Permitting, Inspections and Enforcement Site /Road Plan Review Division

Bella Crown Foundation LLC Property

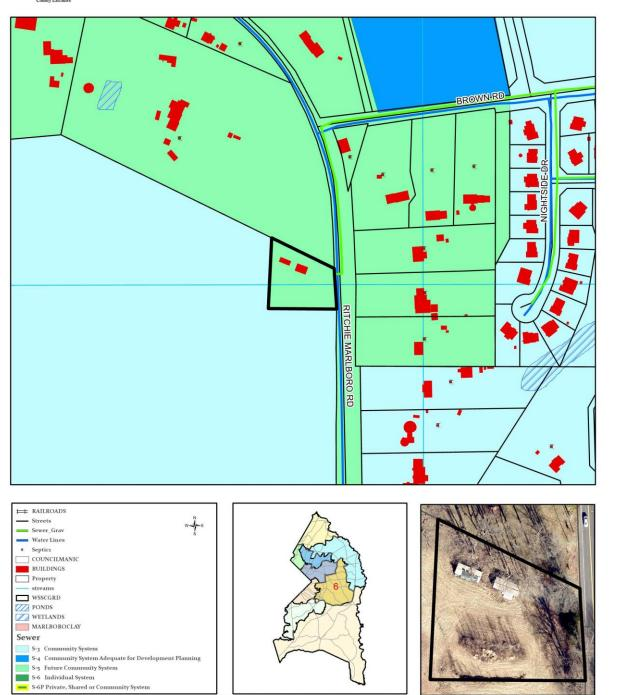
WSSC Grid 204SE10

Category Change 5 to 3





W:\WATER AND SEWER PLAN PROGRAMS_DPIE\Maps_2018 Folder



Angela D. Alsobrooks County Executive

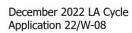
S-3 Community System

S-5 Future Community System
S-6 Individual System
S-6P Private, Shared or Commu

S-4 Community System Adequate for Development Planning

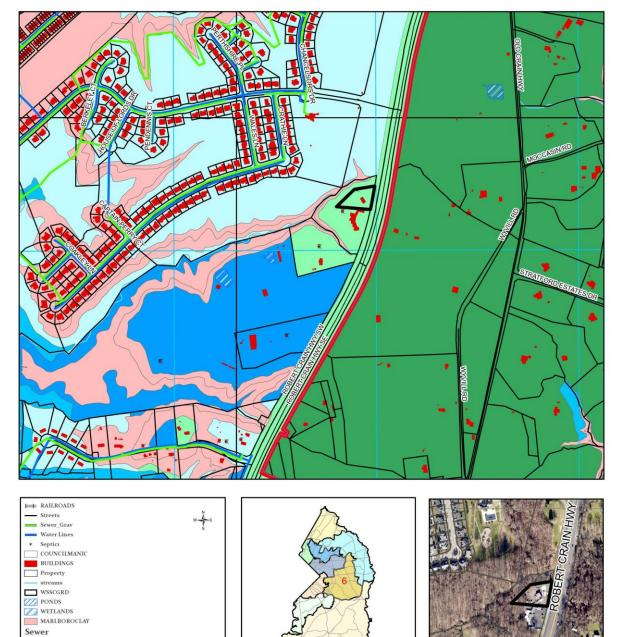
301 Gas N Go WSSC Grid 206SE14

Interim Systems Usage





W:\WATER AND SEWER PLAN PROGRAMS_DPIE\Maps_2018 Folder



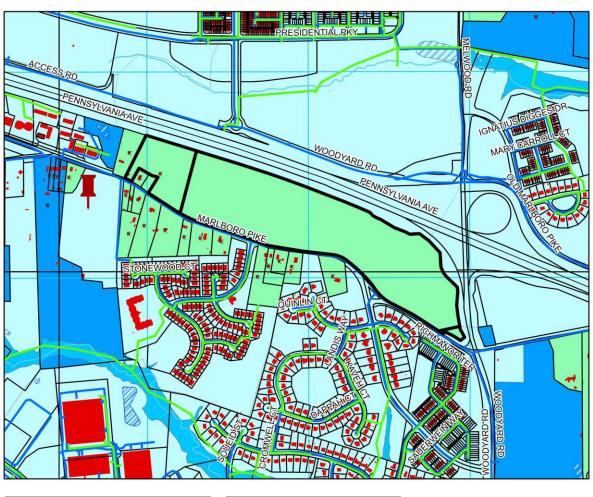



Carozza Property WSSC Grid 207SE09

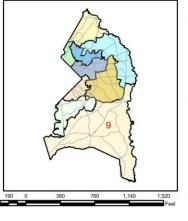
Category Change 5 to 4



December 2022 LA Cycle Application 22/W-09











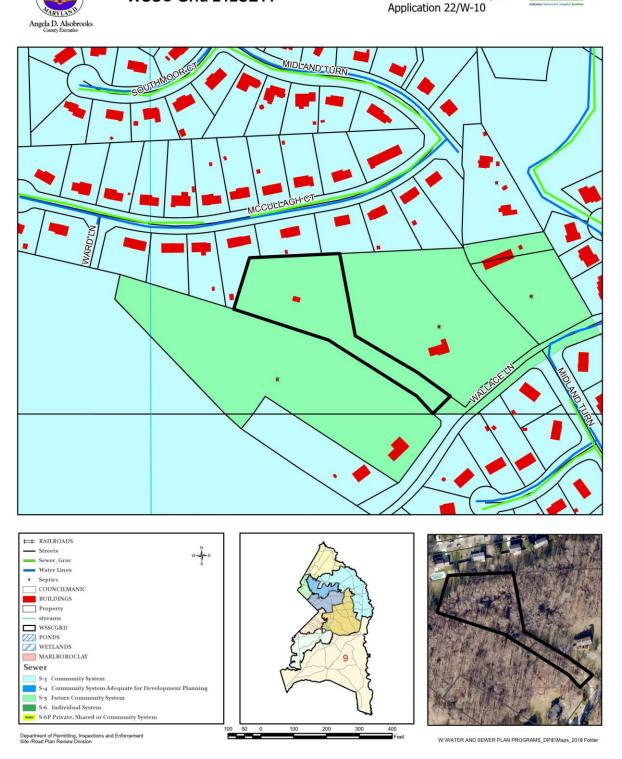
Tucker Property

WSSC Grid 212SE11

Category Change 5 to 3



December 2022 LA Cycle Application 22/W-10





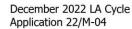
S-6P Private, Shared or Community Sy

Department of Permitting, Inspections and Enforcement Site /Road Plan Review Division

Buick GMC of Brandywine

WSSC Grid 219SE07

Category Change 5 to 3





W:\WATER AND SEWER PLAN PROGRAMS_DPIE\Maps_2018 Folder

