

Today's Agenda

General Overview of the Prince George's County

2018 Water and Sewer Plan

The Water and Sewer Plan

- Directly/indirectly guided by Federal law* and required by State law
- Ensures public water and sewer will be available and affordable
- Goal of the Plan:
 - Ensures County meets all regulatory requirements;
 - Supports managed growth;
 - Protects environmental quality
- Tool for the County to <u>stage development</u> consistent to growth and demand

Review Process for Plan Adoption

Regulators/Agencies/other Stakeholders

- Maryland Department of the Environment*
- Maryland Department of Planning
- Office of the County Executive
- County Council
- DoE (Water and Sewer Plan administration transferred to DPIE 07/17)
- M-NCPPC
- WSSC
- Health Department
- DPIE
- Development Community
- * Regulator of the Water and Sewer Plan

1.1 LEGAL AUTHORITY

Maryland State law and implementing regulations govern the County's Water and Sewer Plan.

- Appendix A -- Environment Article, Title 9, Subtitle 5, "County Water and Sewerage Plans," Sections 9-501 through 9-521 of the Annotated Code of Maryland
- Appendix B -- Code of Maryland Regulations, Title 26, "Department of the Environment," Subtitle 3, Chapter 1, "Planning Water Supply and Sewerage Systems" (COMAR 26.03.01.01 .08).

What's Included in the 2018 Water and Sewer Plan?

General Contents

- Drafted revision through Year-End 2018
- Amendments through August 2019
 - Legislative
 - Administrative
 - Plan 2035 Compliance

Plan Goals

- To meet all regulatory requirements and ensure adequacy of the water and sewer system (See MDE/MDP regulations);
- To support managed development in Prince George's County; and,
- To protect and enhance the environmental and <u>sustainable</u> quality of Prince George's County through sound water and sewer planning.

Plan Objectives

- Provide <u>orderly expansion</u> of community water supply and sewer systems
- Provide for adequate treatment facilities
- Provide methods of financing
- Identify and protect the quality and quantity of water resources and wastewater discharges
- Enhance the quality of life

Plan Objectives --continued

- Meet the objectives of inter-agency agreements
- Implement the goals of the Prince George's County General Plan – Plan 2035
- Ensure the integrity of the Sewer Envelope (GP 2035 Growth Boundary), Rural Tier, and Sustainable Growth Act boundaries (Tiers I, II, III IV)

What's Included in the Plan?

Chapter Contents

- Chapter 1 "Introduction" (DPIE, M-NCPPC)
- Chapter 2 "Framework for Water and Sewer Planning" (M-NCPPC)
- Chapter 3 "Water Plan for Community Systems" (WSSC)
- Chapter 4 "Sewer Plan for Community Systems" (WSSC)
- Chapter 5 "Rural Sanitation" (PGCHD)
- Chapter 6 "Procedures for Adopting or Amending the Plan" (DPIE)

What's Different?

- Coordination with new County plans, programs and policies
- Highlights emerging water and sewer planning issues
- Map revisions and category adjustments
- Proposes changes to the Amendment Processes
- General updates and corrections Text
- Correction of Drafting errors Maps

Coordination with County Plans and Policies

- Assures consistency with state, county and local plans and policies
 - New planning and policy documents
 - Plan 2035 and other Functional Master Plans
 Inclusion of policies governing :
 - » Water Resources Plan
 - » Watershed Implementation Plan (WIP)
 - » Sustainable Growth Act (SB 236)
 - » Sustainable and innovative practices

Highlight revised and emerging water and sewer planning issues

- Revised issues incorporated into the 2018 Plan
 - Strategic planning for sewage treatment and transmission capacity
 - Sanitary Sewage Overflow (SSO) Consent Decree and required improvements
 - SGA Tiers replace GP 2002 Tiers
 - Unserved and Underserved areas (sewer)
 - Water re-use (grey water)
 - Water conservation

Highlight emerging water and sewer planning issues ...continued

 The County vision(s) on Green and Sustainable initiatives, and other environmental matters that affect water and sewer planning

General Updates and Corrections

- All data reviewed and updated
- New maps on:
 - Rural Tier/Sewer Envelope/Growth Boundary
 - High Quality (Tier II) Waters*
 - Geologic Formation*
 - Zoning *
 - Land Use*
 - Government Institutions*
 - Sustainable Growth Act Tiers*
- All Category Change amendments since 2008

Proposed Changes to the Amendment Process

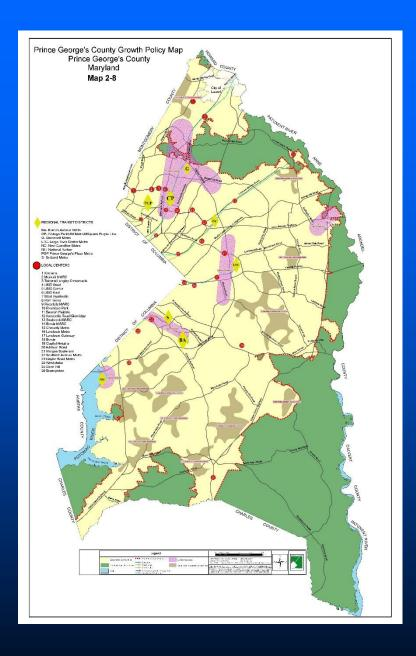
- Enhance amendment criteria
 - Fiscal impact on County services
 - Adherence to Plan 2035, Functional Master Plans, and other plans/policies
- Revise amendment processes
- Restructured and Increased Fees
 - More closely related to costs associated with review processing <u>and inflation</u>

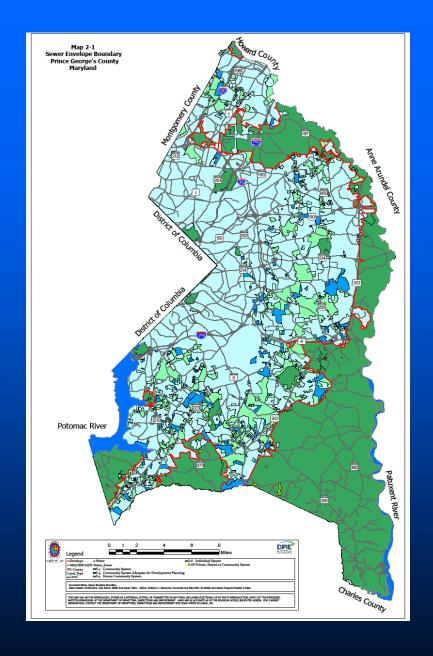
2018 Water and Sewer Plan Appendices

- Appendix A the State Environment Article, Title 9, Subtitle 5
- Appendix B the Annotated Code of Maryland Regulation Title 26, Subtitle 03
- ■Appendix C Water Category Map (updated 09.09.19)
- ■Appendix D Sewer Category Map (updated 09.09.19)
- ■Appendix E Glossary
- Appendix F WSSC Standard Procedures #0 96-01
- Appendix G Final Draft W & S Extensions ...unserved and underserved

Map Revisions and Category Adjustments

- Maps approved as part of the Plan
 - All amendments since CR-91-2008 (on-going)
- Sewer Envelope boundary designations
 - Compliance with adopted General Plan 2035
 Growth Boundary and amendments



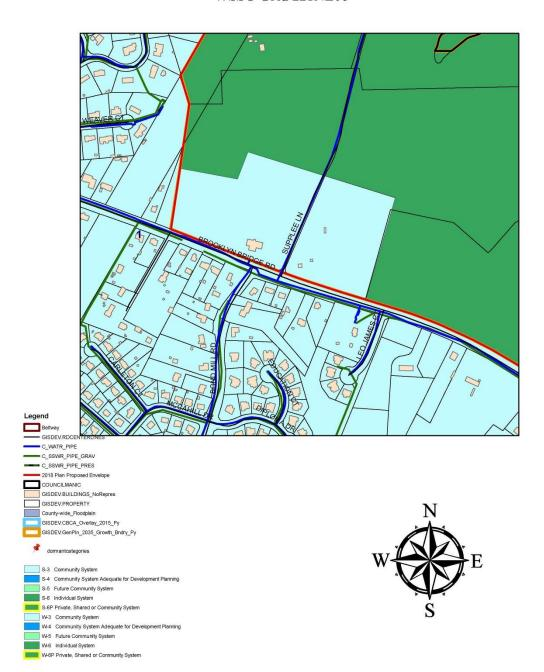




Revisions (Handouts)

- Text revisions for Appendix 2-2 and Appendix 2-3 (09.09.19)
- Revised Water Map (09.09.19)
- Revised Sewer Map (09.09.19)

West Laurel Recreational Center WSSC Grid 221NE06



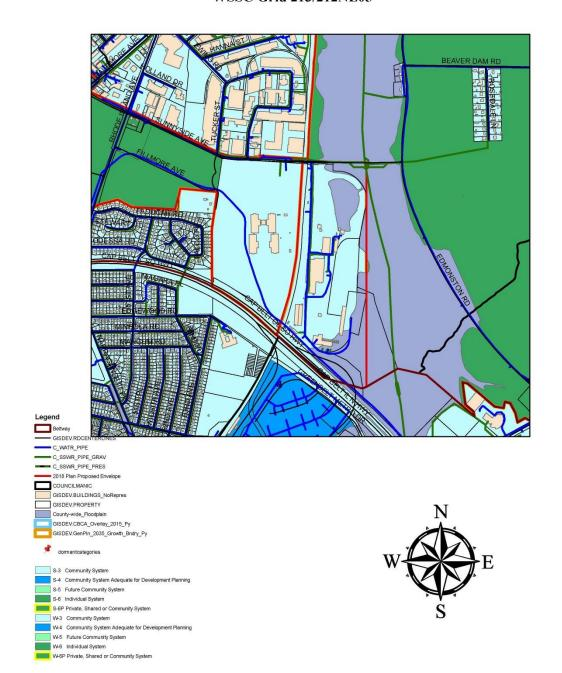
West Laurel Recreational Center WSSC Grid 221NE06







USDA - BARC WSSC Grid 213/212NE05



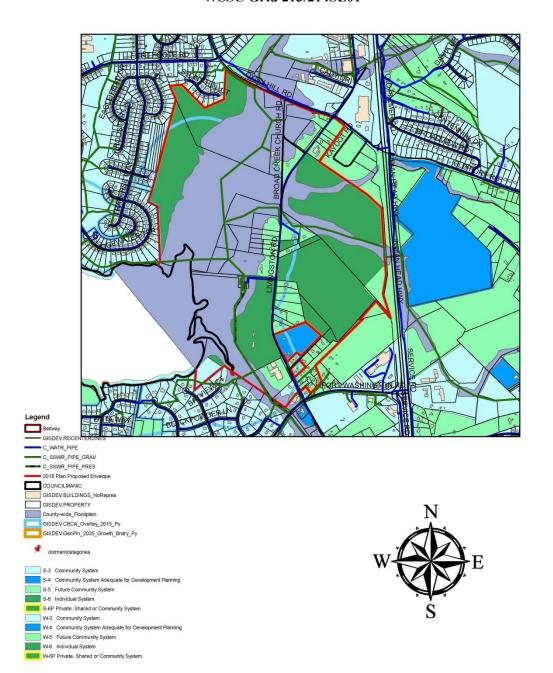
USDA - BARC WSSC Grid 213/212NE05







Broad Creek Areas WSSC Grid 213/214SE01



Broad Creek Areas WSSC Grid 213/214SE01









ADOPTION OF THE

2018 WATER AND SEWER PLAN