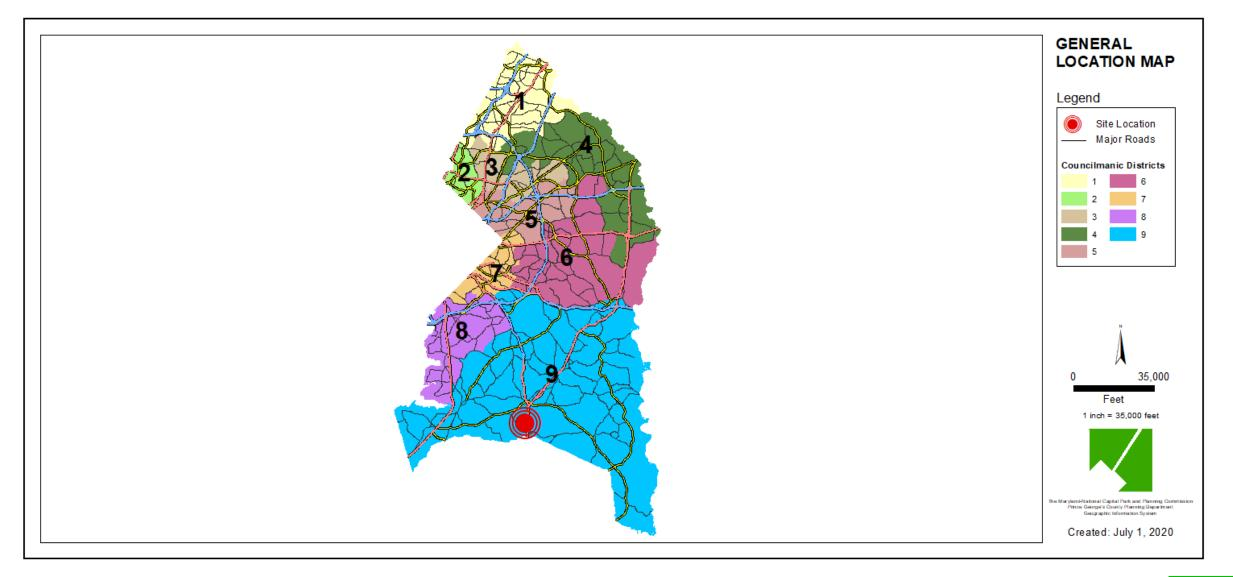
ITEM: CASE: SDP-1803

7-ELEVEN AT BRANDYWINE VILLAGE



THE PRINCE GEORGE'S COUNTY PLANNING DEPARTMENT

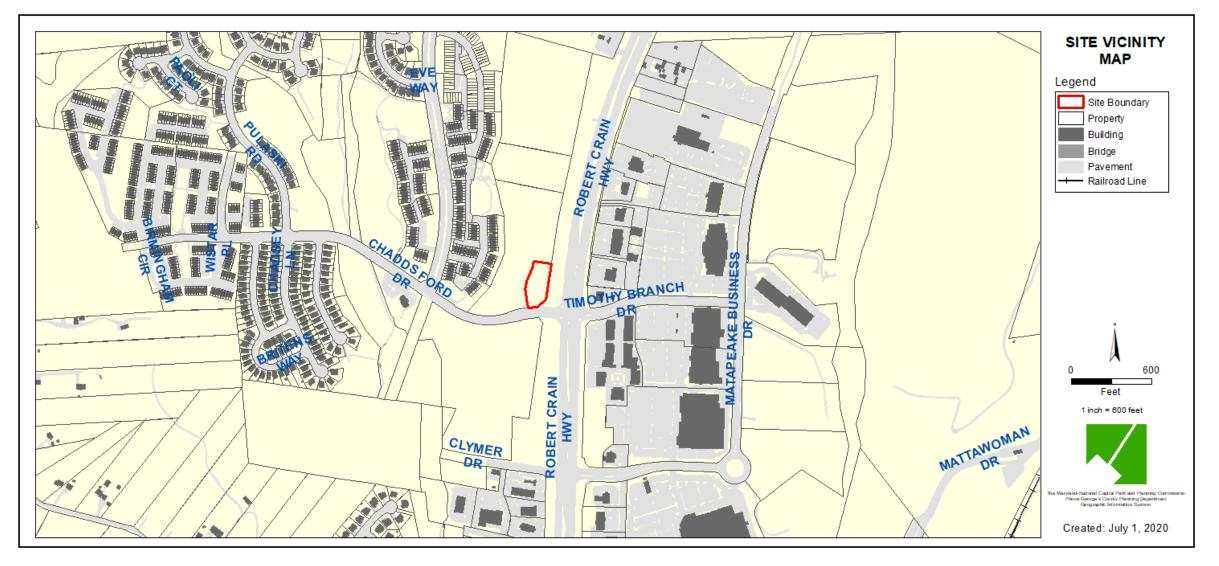
GENERAL LOCATION MAP





Slide 2 of 16

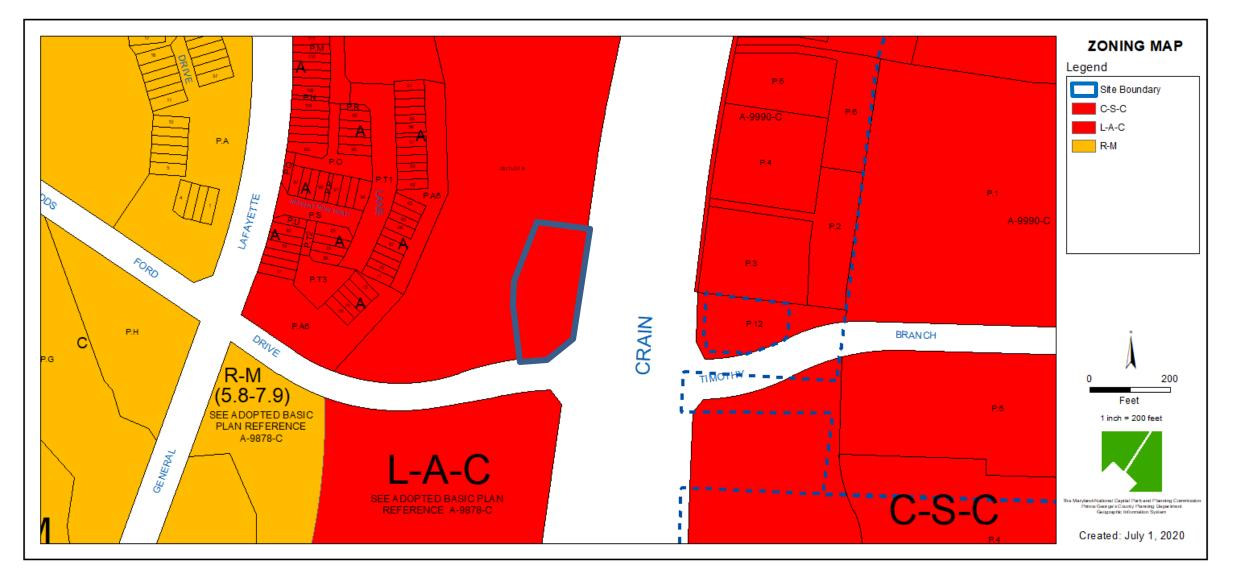
SITE VICINITY





Slide 3 of 16

ZONING MAP





Slide 4 of 16

AERIAL MAP





Slide 5 of 16

SITE MAP





Slide 6 of 16

MASTER PLAN RIGHT-OF-WAY MAP





Slide 7 of 16

BIRD'S-EYE VIEW WITH APPROXIMATE SITE BOUNDARY OUTLINED IN YELLOW



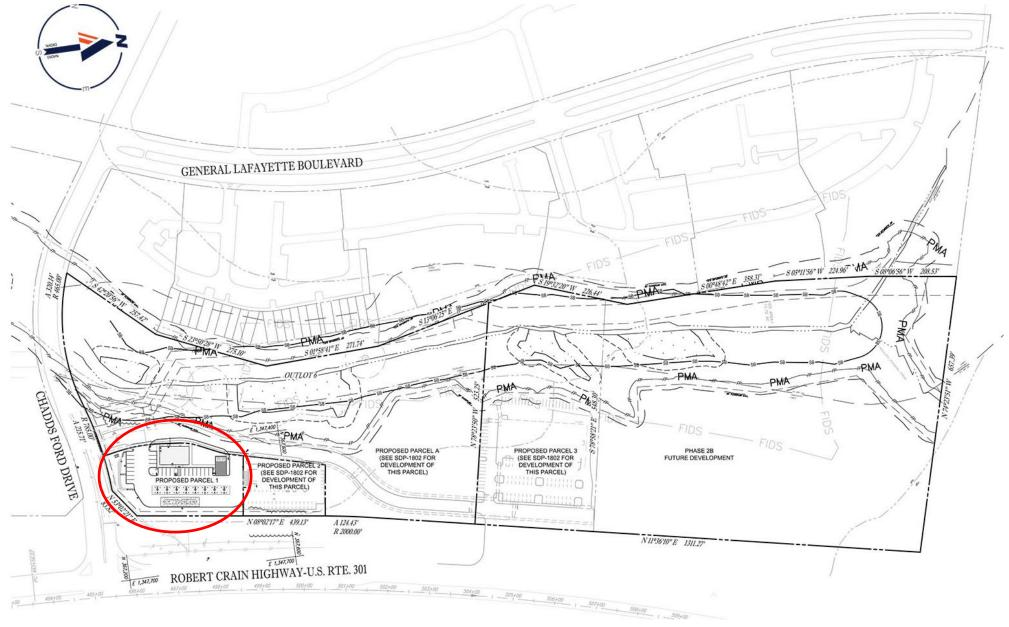


Slide 8 of 16

DRD

THE DEVELOPMENT REVIEW DIVISION

OVERALL SITE PLAN



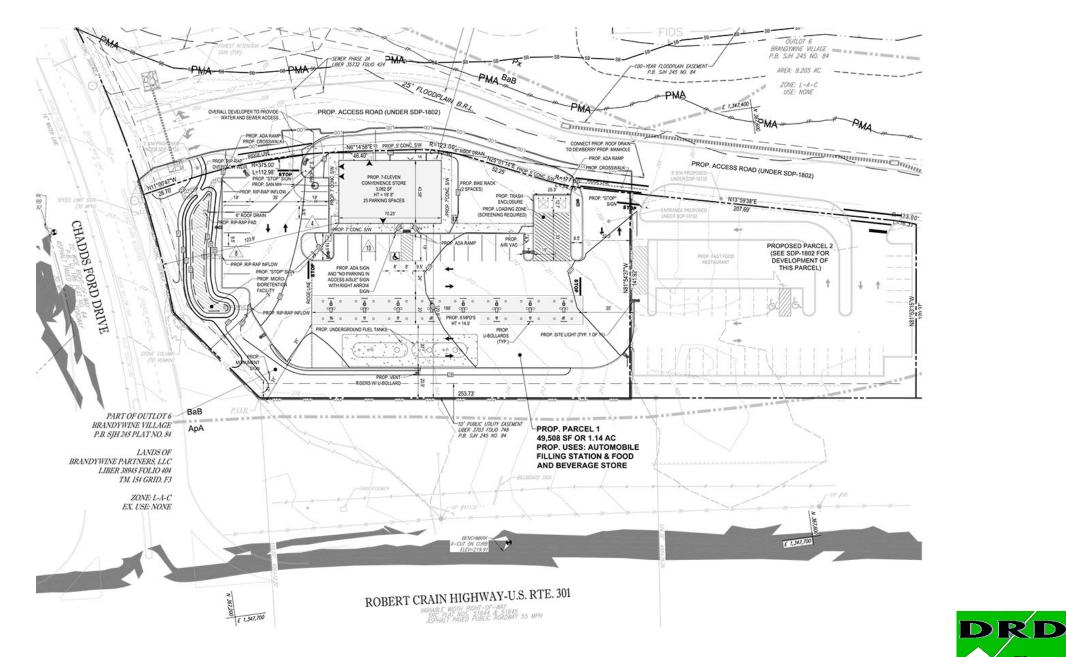
Slide 9 of 16

THE

DEVELOPMENT REVIEW DIVISION

SITE PLAN





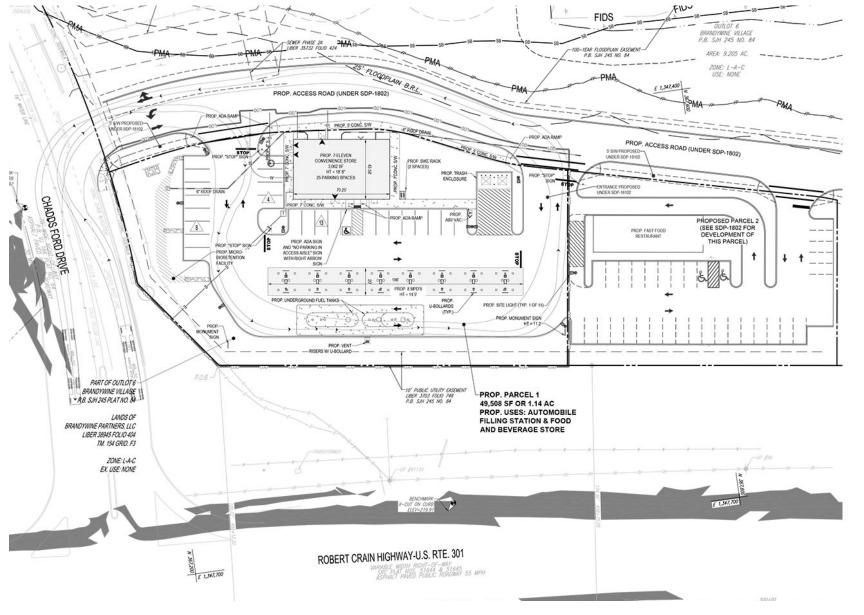
DRD

THE

DEVELOPMENT REVIEW

TRUCK TURN EXHIBIT






Slide 11 of 16

THE

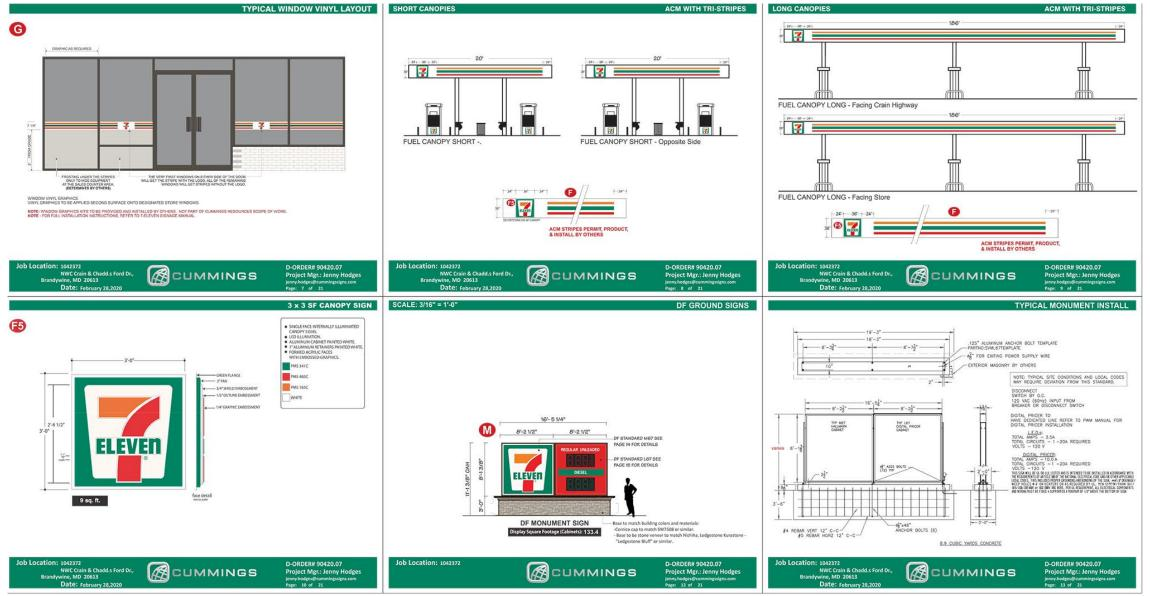
DEVELOPMENT REVIEW DIVISION

SIGNAGE DETAILS



Slide 12 of 16

SIGNAGE DETAILS



Slide 13 of 16


DC date: 3/22/2021

THE DEVELOPMENT REVIEW DIVISION

DRD

THE

DEVELOPMENT REVIEW DIVISION



Slide 14 of 16

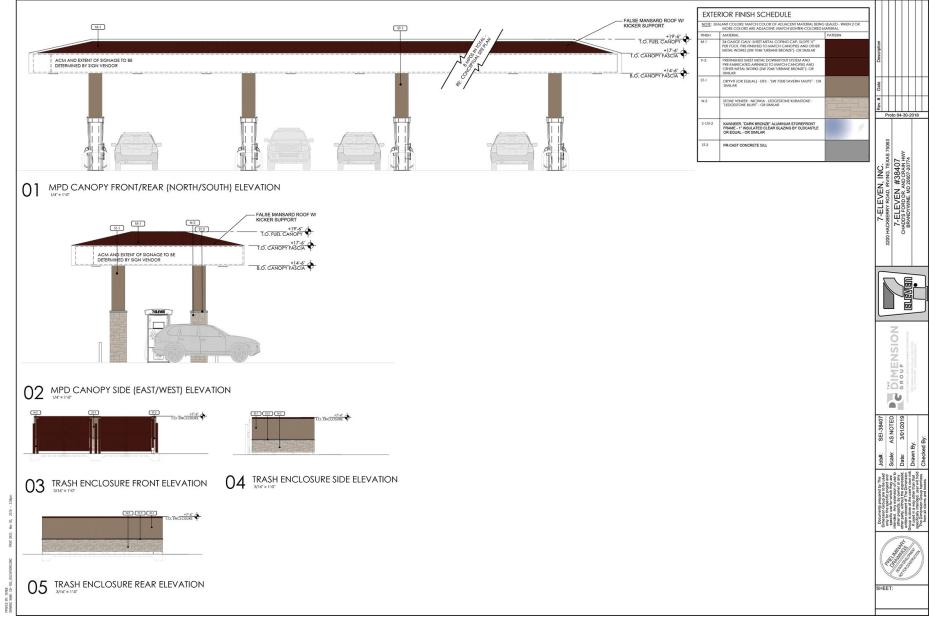
ELEVATIONS



DRD THE DEVELOPMENT REVIEW DEVIENON

Slide 15 of 16

ELEVATIONS





Slide 16 of 16